

HAWAIIAN HOMES COMMISSION , DEPARTMENT OF HAWAIIAN HOME LANDS

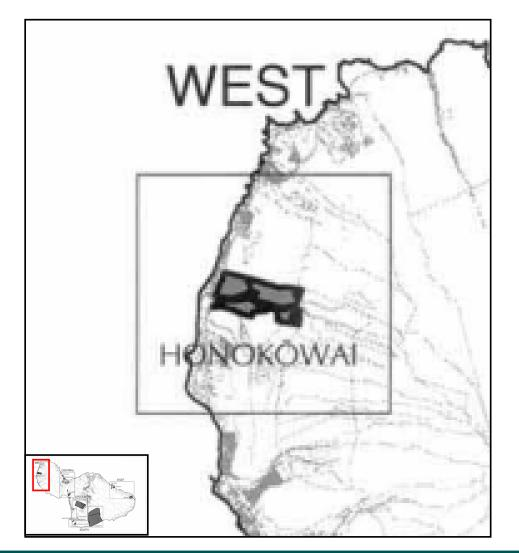


Maui Island Plan Amendment to Land Use Designations

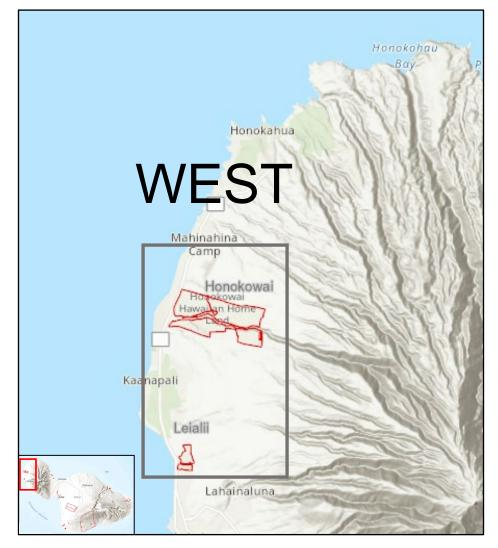
March 19-20 2022



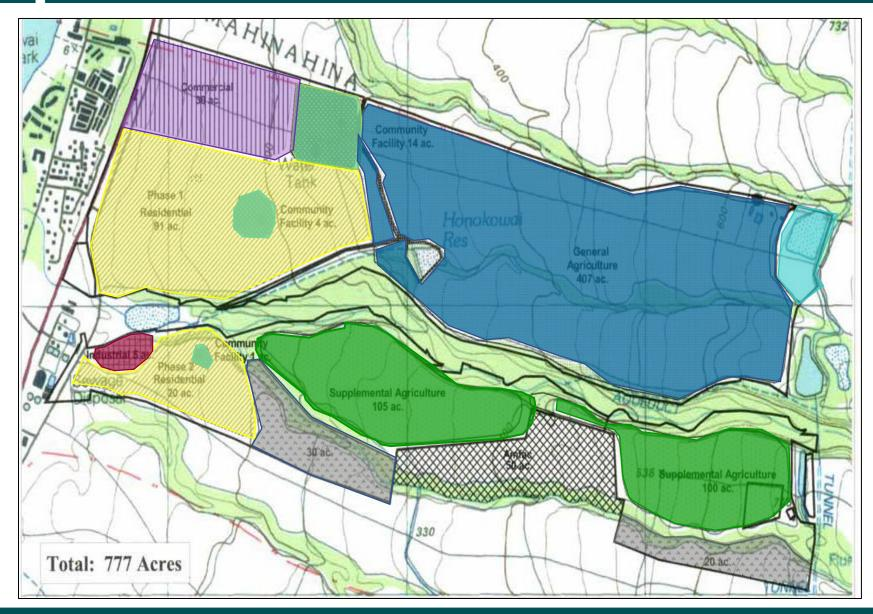
2004 Land Inventory



Current Land Inventory




Maui Island Plan- Honokōwai- Existing



<u>Current Land Use</u> <u>Designations</u>

Land Use Designation	Lan Use Acres
Residential	111
General Agriculture	407
Community Use	19
Industrial	5
Commercial Use	30
Supplemental Agriculture	205
Total Acreage	777



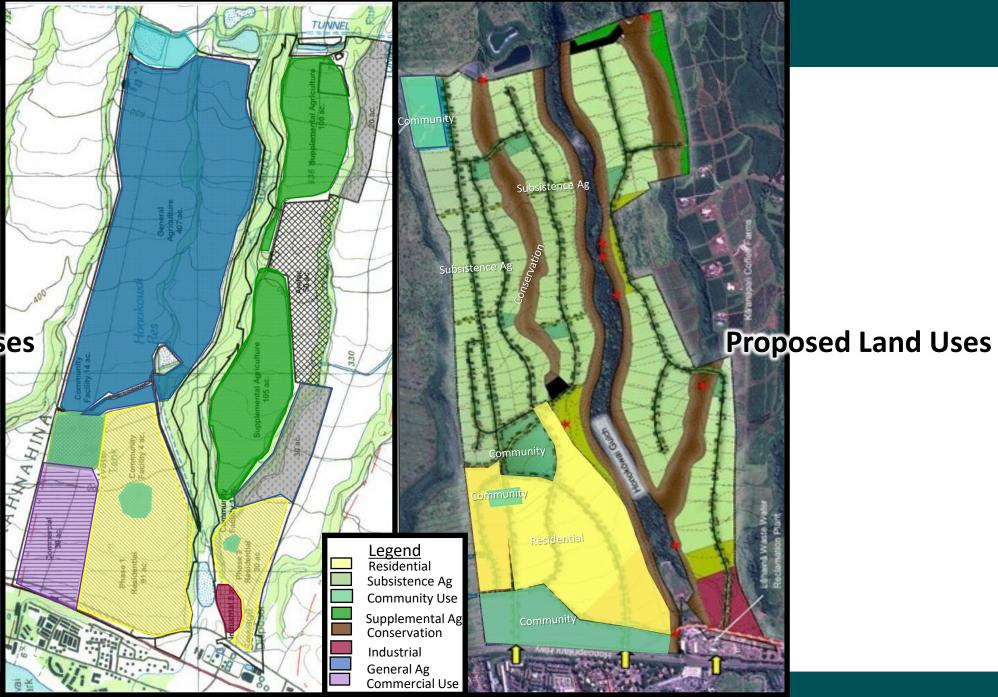
Maui Island Plan- Honokōwai- Proposed



Proposed Changes to Land Use Designations

Land Use Designation	Available for Homestead Use	Current Maui Island Plan (2004) Acres	Proposed Acres Total by Designation
Subsistence Agriculture	Yes	0	342
Residential	Yes	111	112
Supplemental Agriculture	Yes	205	14
Community Use	No	19	89
Commercial Use	No	30	0
Conservation	No	0	146
Industrial	No	5	16
General Agriculture	No	407	0
Total Acreage		777	777

Current Land Uses



Mahalo

Schedule Milestones

January 2019-July February January 2021 2021 2022 2023 2022 • 30-day • Begin Phase I • Community & • Draft EA was Implementation challenge • HHC approved Stakeholder published period begins based on Final EA/FONSI Meetings • Begin Phase I availability of • HHC approves design funds amendment to Maui Island Plan to reflect proposed uses

Honokōwai Master Plan





DEPARTMENT OF HAWAIIAN HOME LANDS

www.dhhl.hawaii.gov