

## Pu'u 'Ōpae Special Area Plan & Settlement Plan

**Beneficiary Consultation** 

King Kaumuali'i School November 15, 2018 6:30 pm – 8:30 pm

# Meeting Objectives

- By the end of the meeting, we will have:
- ☐ Discussed strategies, challenges, needs, and concerns for Pu'u 'Ōpae
- ☐ A shared understanding of common goals, circumstances, and expectations
- ☐ Identified key elements of the beneficiary's vision for Pu'u 'Ōpae
- ☐ A shared understanding of the details to complete the Pu'u 'Ōpae project





Beneficiary
Meeting #1 Input
on Settlement
Plan
(Tonight's

Beneficiary
Meeting #2 Input
on Lot Schemes
& Preferred
Option
(Jan 2019)

#### Project Timeline



Meeting)







G70 Draft Lot Schemes for Settlement Plan (Dec 2018) Informational Presentation of Settlement Plan to HHC (open to comments)

(Feb 2019)





Draft EA Completed & Filed with OEQC with 30-day public comment (March 2019)

#### Project Timeline

Draft FEA/FONSI based upon public review and comment (May 2019)











Beneficiary Meeting #3 Presentation of EA Findings (open to comments) (April 2019)

Presentation to HHC of SP/SAP and FEA/FONSI for approval (open to comments)

(June 2019)







# Living on the Waitlist

- There are 2,543 combined agriculture and pastoral waitlisters for the Island of Kaua'i
- ➤ Many people have been waiting for more than 30 years
- ➤ Present day planning for DHHL Kaua'i lands to target approximately 20% of the current waitlist



# Discussion Questions



What does the opportunity at Pu'u 'Ōpae mean to you?



What do you want to see at Pu'u 'Ōpae?



What is your mana'o about community?



How would you like to be kept informed?





# Mentimeter



- ✓ Please go to <a href="www.menti.com">www.menti.com</a> (Questions 1-3)
- ✓ Enter the code: 65 19 93
- ✓ Series of questions with responses in live time by all participants
- Responses will become part of the consultation report



# What is the Kuleana Homestead Program?

- ✓ Kuleana Homestead leases are designated for unimproved available Hawaiian home lands.
- ✓ Available Hawaiian home lands may be selected for kuleana homestead leases by the commission because of excessive costs to develop the tract, due to such factors as:
  - ✓ Physical characteristics of the land
  - ✓ Distance from existing utilities



## Kuleana Homestead Program

- ✓ The purpose of kuleana homestead leases is to provide Hawaiians with opportunities for subsistence use of lands
- ✓ Suitable lessees are those willing to live on the land and accept an unimproved lot
- ✓ Such parcels only required a right of way to access the site





#### Kuleana Homesteading Process

- ✓ Develop a plan for settlement of the designated tract
- ✓ Participate as an active member in the kuleana homestead association to develop and comply with the association's rules and agreements
- ✓ Accept the lot in its "as is" condition
- ✓ Participate in the maintenance of the right-of-way to the kuleana homestead tract and lots









# Ongoing Kuleana Homestead Projects and Opportunities

#### Pu'u 'Ōpae:

Agricultural kuleana homesteading in West Kaua'i

#### Anahola:

Agricultural and pastoral kuleana homesteading in Northeastern Kaua'i







# Kahikinui Project: A Story of Lessons

**Traditional Lease Awards** 

> Funding and waiting issues

Non-traditional lease awards

- ➤ Clarity and communication
- ➤ Beneficiary education and training
- ➤ Help with basic utilities, infrastructure, and funds









#### **Existing Conditions**

- ➤ Pu'u 'Ōpae is located in Waimea, West Kaua'i
- ► Land area of 14,556 acres Project area is 1,192 acres
- ➤ Rural open space character
- Undeveloped lands used for historical sugarcane use
- > Limited & limiting access
- Surface water 6.903
  MGD from the KODIS is
  reserved for DHHL Waimea



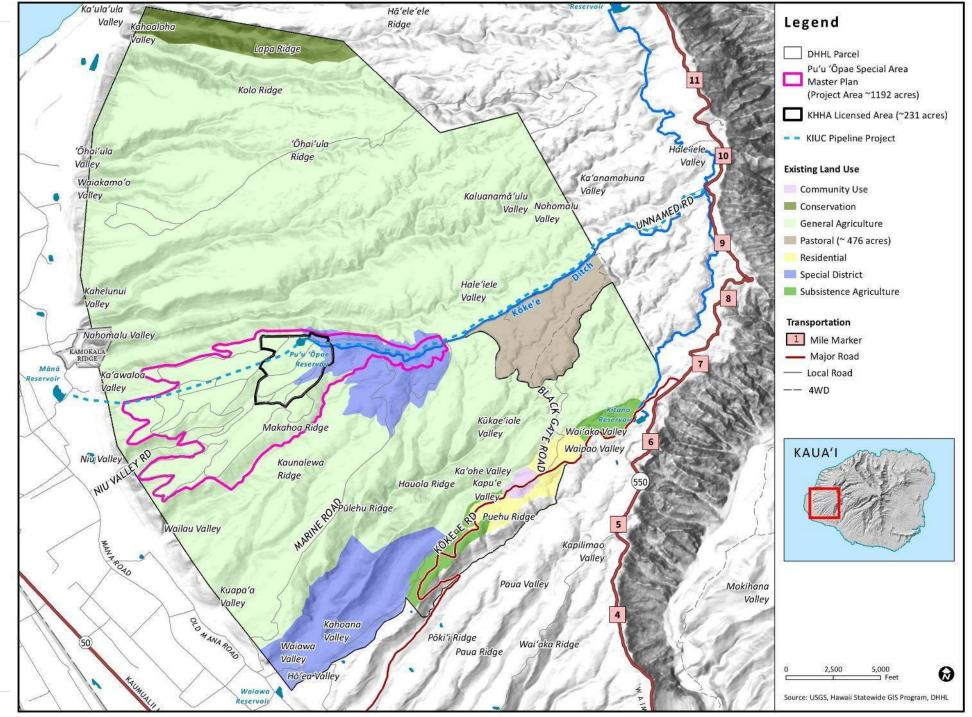






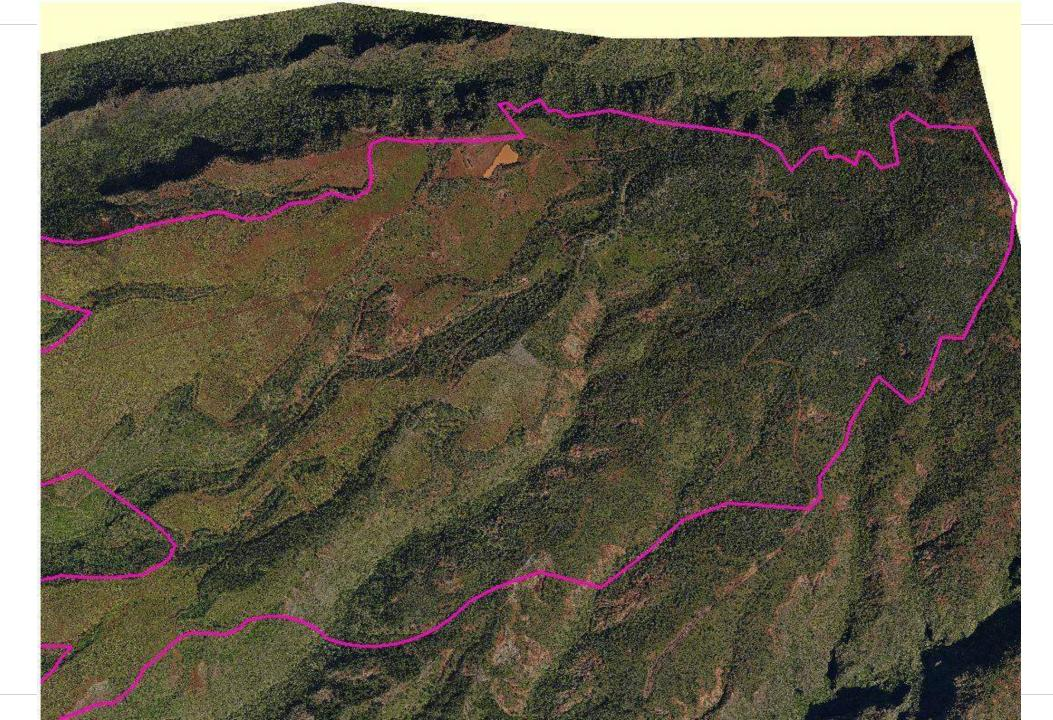


# Existing DHHL Land Use












*G*70









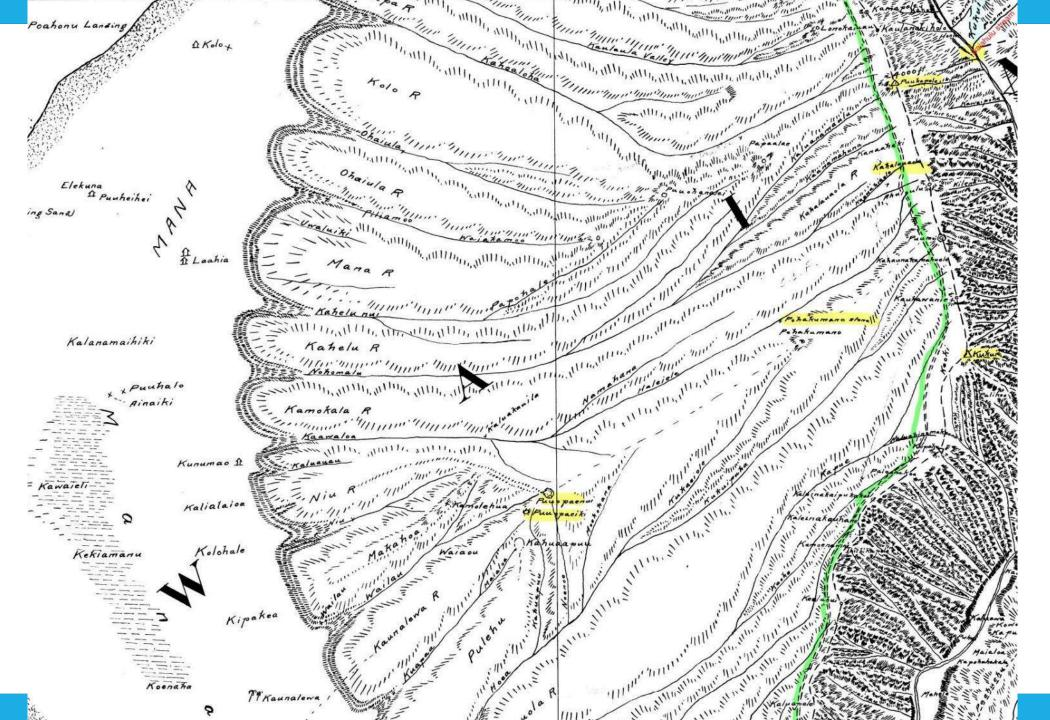




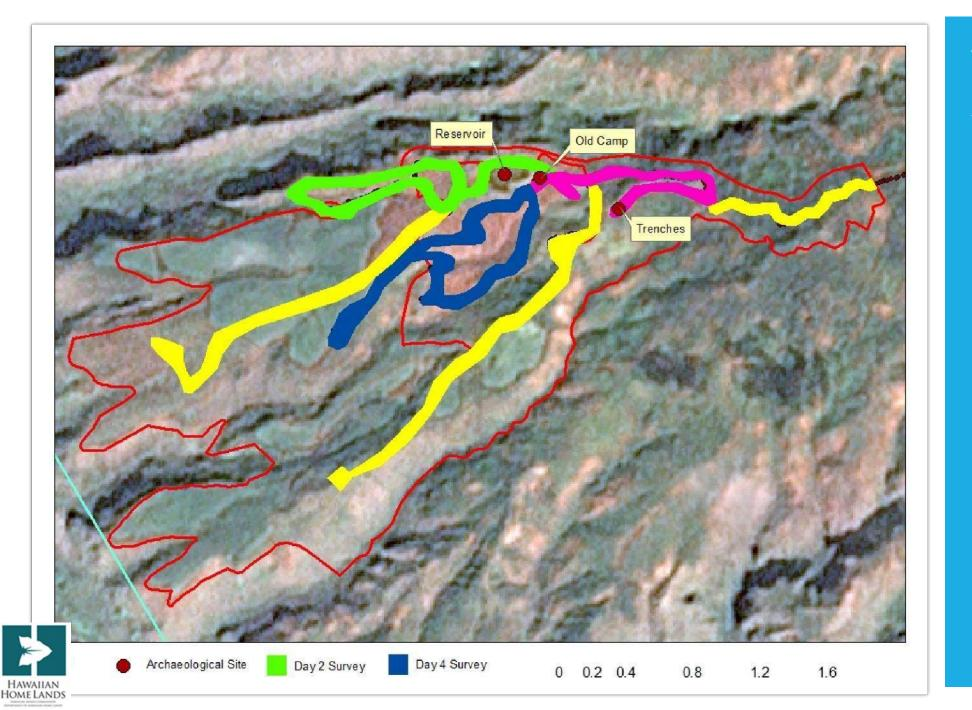












Archaeological Reconnaissance Survey

3 Historic Properties were Identified:

- ➤ Military
  Trenches
- ➤ Plantation Camp
- ≻Pu'u 'Ōpae Reservoir





#### Historic Properties

Military Trenches:

An old military trench about 1 meter deep and 2 meters wide

Artifacts at the site include: green asphalt roofing material, miscellaneous metal pieces, and bullet shells.





## **Historic Properties**

Pu'u 'Ōpae Old Camp:

Two steel water tanks were identified just east of the reservoir

Other historic artifacts include ceramic fragments, metal pieces, and old Coca Cola bottles



# Historic Properties

Reservoir with associated water control features

Findings of KIUC project to complement the ongoing effort.

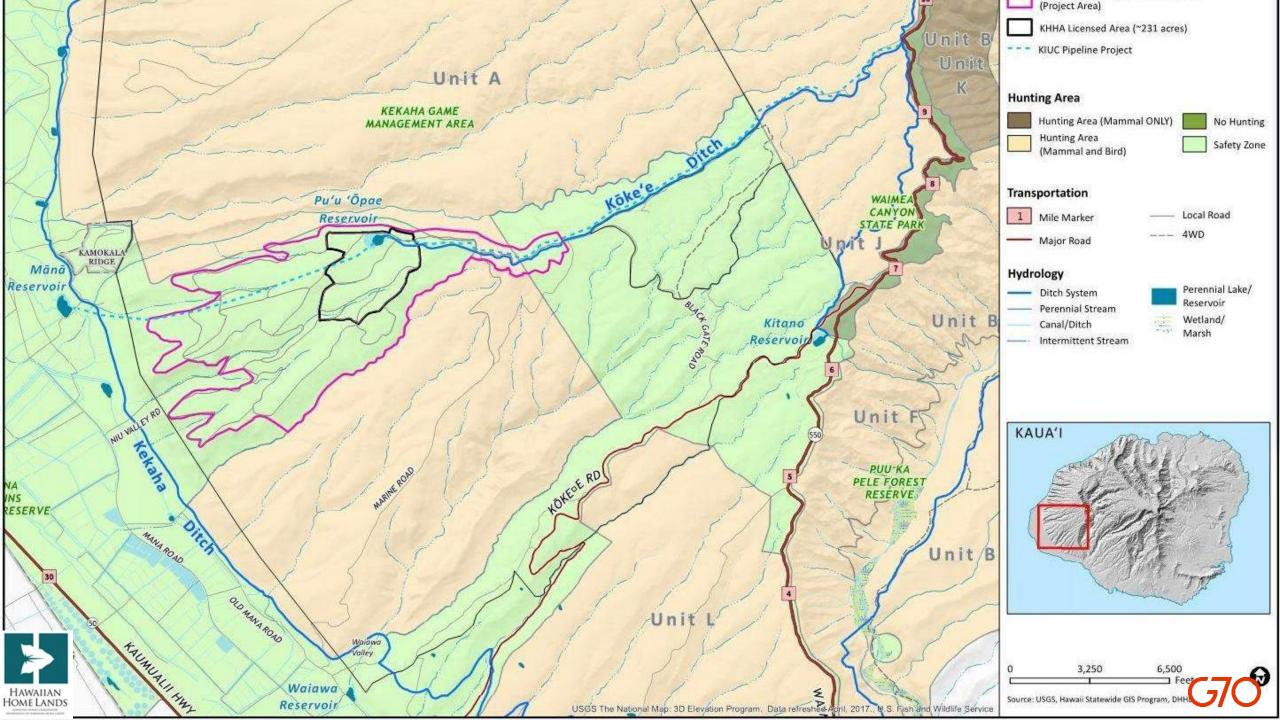
SAP/SP considers the improvements of the reservoir as a historic property for adaptive reuse but is primary source water.

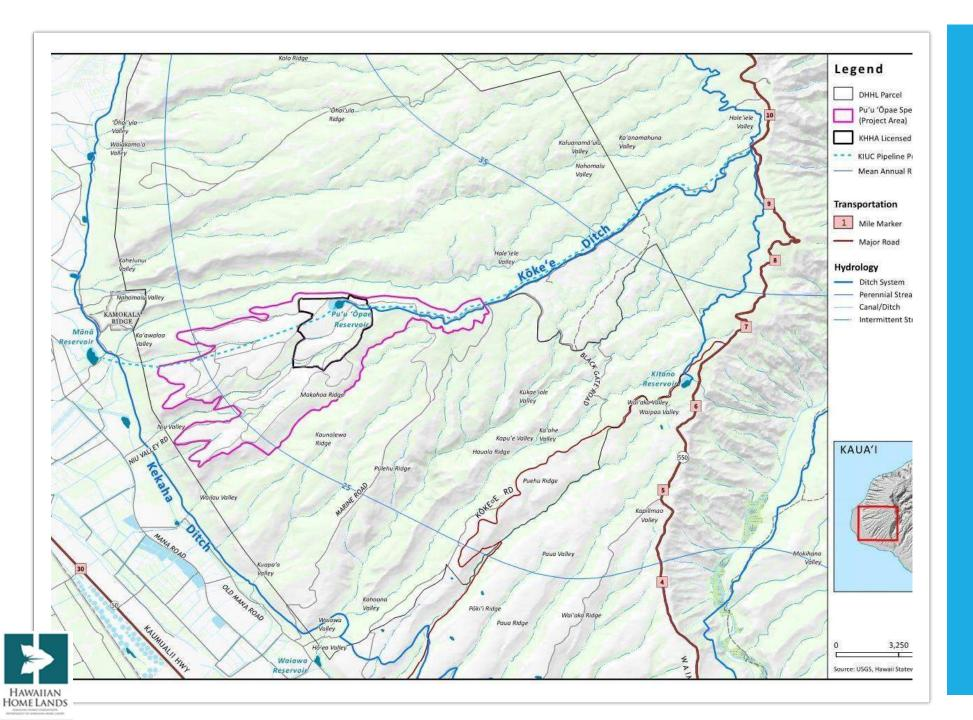












#### Rainfall

Sufficient

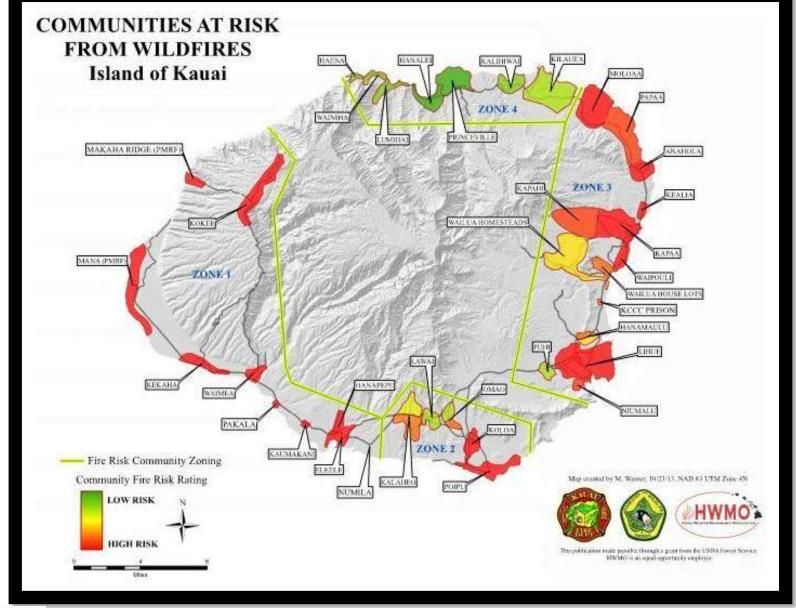
 rainfall trends
 are needed for
 agricultural uses

 Conditions are typically dry enough to pose high wildfire hazards for the area.



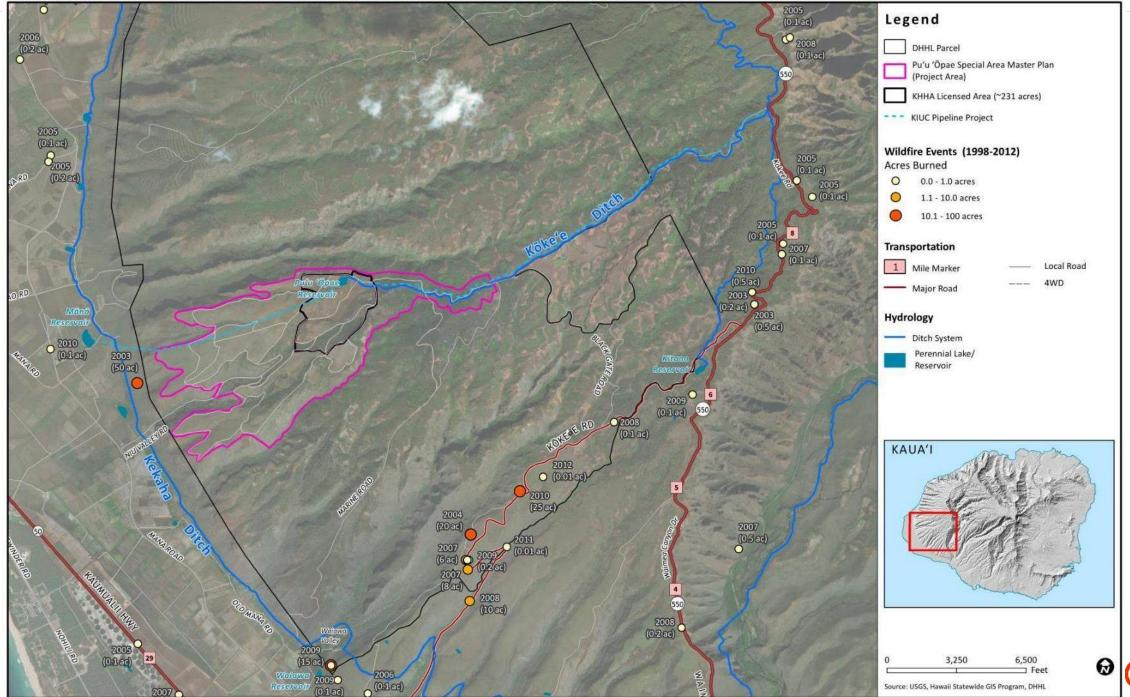
#### Wildfire Hazard

- The Pu'u 'Ōpae project area is located within an area that has a high wildfire hazard for the following reasons:
  - Steep slopes
  - Ravines, chutes, and saddles
  - Low precipitation seasonal droughts
  - Frequent winds over 15 mph
  - Contiguous uninterrupted vegetation



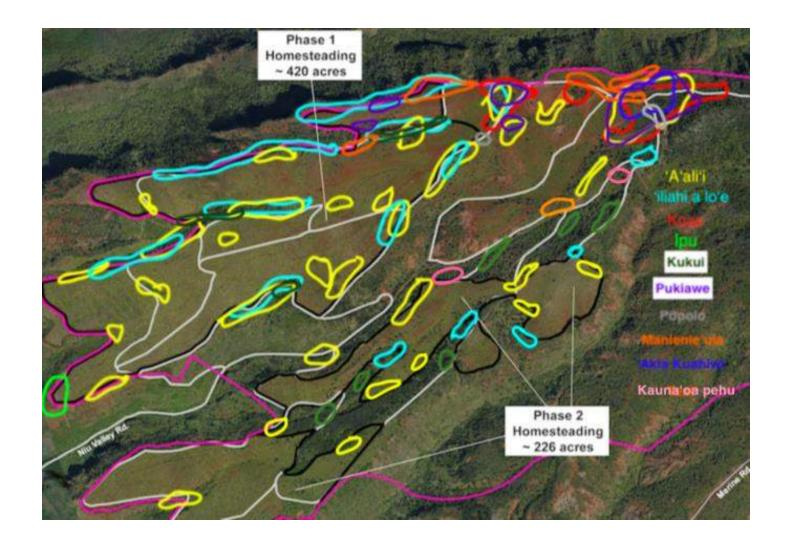














Portion of Biological Species Table

STATUS KEY:		LOCATION KEY:	ABUNDANCE KEY:			
A= Alien Species (Intoduced by man after the arrival of Capt Cook in1778)	E= Endemic Species (Only found in Hawaii)	A: Phase 1	1= Low Occurrence <5 times in each site it was found in. Letters parentheses (ABC) tell which site the relative abundance refers to			
P= Polynesian Intro. (Introduced by Polynesians prior to 1778)	I= Indigenous Species (Native to Hawaii and elsewhere)		2 -4= Relatively Low to Abundant within each site it occurred. 5= Dominant relative to all other species; found throughout site, ex. bottom			
Family	Species	Hawaiian Name	Common Name	Status	Location	Abundance
CURCUBITACEAE						
	Lagenaria siceraria		i i	P	A	1
EPACRIDACEAE				-		ı
	Leptechophylla tameiameiae	Pūkiawe, 'A'ali'i mahu, Kānehoa, Maiele, Kāwa'u		1	A	2
EUPHORBIACEAE						
	Aleurites molucanna	Kukui	Candlenut Tree	P	А	1
	Ricinus communis	Pā'alai	Castor Bean	A	А	Ž
FABACEAE		i c		v.		
	Acacia koa	Koa		E	A	2
1	Acacia meamsii		Black Wattle	А	A	3
	Crotalaria pallida	Kükaehoki, Kolomona (Ni'ihau)	Smooth Rattlepod	А	A	3
	Desmodium incanum	Ka'imi	Spanish clover	A	A	3
































### **Project Overview**

- ∘ Project area of ~1,192 acres:
  - 231 acres under DHHL License No. 816 by KHHA.
  - KIUC hydroelectric project to repair the entire length of the Kōke'e Ditch System to Pu'u Moe Divide.

Pu'u 'Ōpae Special Area Plan:

- Reflective of KHHA Farm and Irrigation
   Plan and relevant DHHL plans and policies
- Focuses on maximizing kuleana homestead opportunities for subsistence agriculture



# Project Elements and Goals

Natural and Cultural Resource Management

Access and Agricultural Use

Utilities and Infrastructure

Renewable Energy

Wildfire Risk and Management

### Project Work to Date

- Special Area Plan
- Surveys
- Stakeholder meetings and HHC Presentation
- Biological (flora/fauna) study
- Archaeological study
- Fly-over imagery (aerial and DEM)
- GIS mapping based on multiple sources
- Preliminary Engineering studies



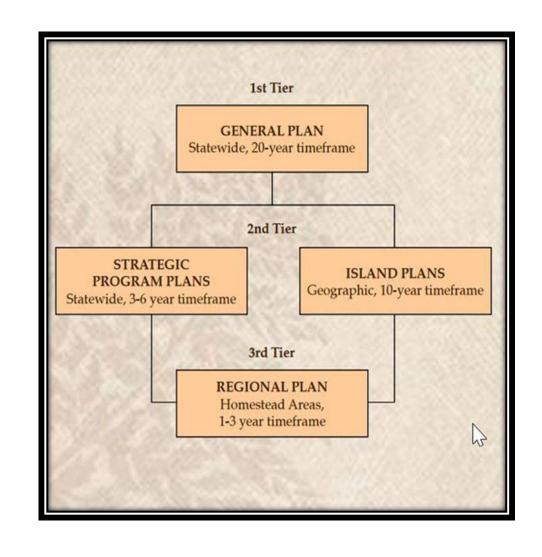
# Project Alignment with Existing Plans and Policies

Hawaiian Homes Commission Act

**DHHL General Plan** 

DHHL Kaua'i Island Plan

DHHL West Kaua'i Regional Plan









#### Hawaiian Homes Commission Act

- ✓ Serve beneficiaries
- ✓ Provide for the rehabilitation of native Hawaiians through a government-sponsored homesteading program








#### DHHL General Plan

- ✓ Utilize Hawaiian Home Lands for appropriate uses
- ✓ Reconnect Hawaiians to land and practices that are integral to their cultural identity
- ✓ Promote the self-sufficiency of the local community
- ✓ Protect and manage natural and cultural resources
- ✓ Conserve the most productive agriculture lands for intensive agriculture and pastoral use





#### DHHL Kaua'i Island Plan

- ✓ Support community based economic development
- ✓ Provide opportunities for traditional healing and therapies
- ✓ Protect open space and natural resources





#### DHHL West Kaua'i Regional Plan

- ✓ Maintain the reservoir for use by agricultural users
- ✓ Develop renewable energy projects compatible with agriculture
- ✓ Include access road and road maintenance

Projects suggested for Pu'u 'Ōpae:


- ✓ Taro growing and other diversified crops
- ✓ Hydroelectric power generation
- ✓ Culture or wellness center



#### Settlement Plan

Applicants, together with DHHL, must develop a plan for settlement and development of the designated tract (HAR §10-3-30). The Settlement Plan must include:

- ✓ Location and description of the tract of land
- ✓ Size and number of lots to be awarded.
- ✓ Location of community center and common areas
- ✓ Proposals for community management and economic development
- ✓ Preservation of significant historical archaeological, and biological sites
- √ Settlement timetable





# Mentimeter



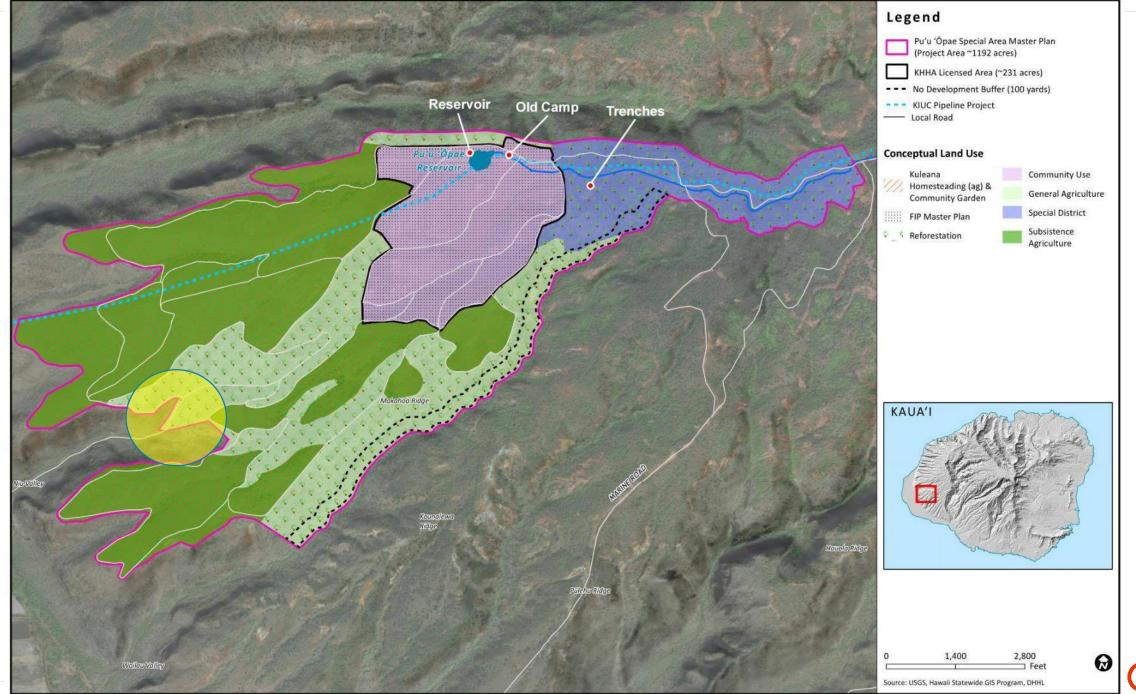
- ✓ Please go to <u>www.menti.com</u> (Questions 4-7)
- ✓ Enter the code: 65 19 93
- ✓ Series of questions with responses in live time by all participants
- ✓ Responses will become part of the consultation report

#### Settlement Plan: Selection and Planning Criteria

Criteria	Value
Topography	Less than 15% slopes, away from drainage
	ways and flood hazards
Proximity to Roadways	Existing dirt roads
Size	0.25 to 1-acre lots
Proximity to Water	Puʻu ʻŌpae Reservoir & KODIS proximity
KIUC Improvements	Incorporate synergies in the two projects
Wildfire Risk	Sited away from fuel sources, easy wildfire
	dispersal
Hunting Boundaries	Sited away from existing hunting zones and
	well within safety zones
Proximity to Natural and	Sited away from denser areas of intact
Cultural Resources	native forested areas, and traditional,
	cultural sites and features.

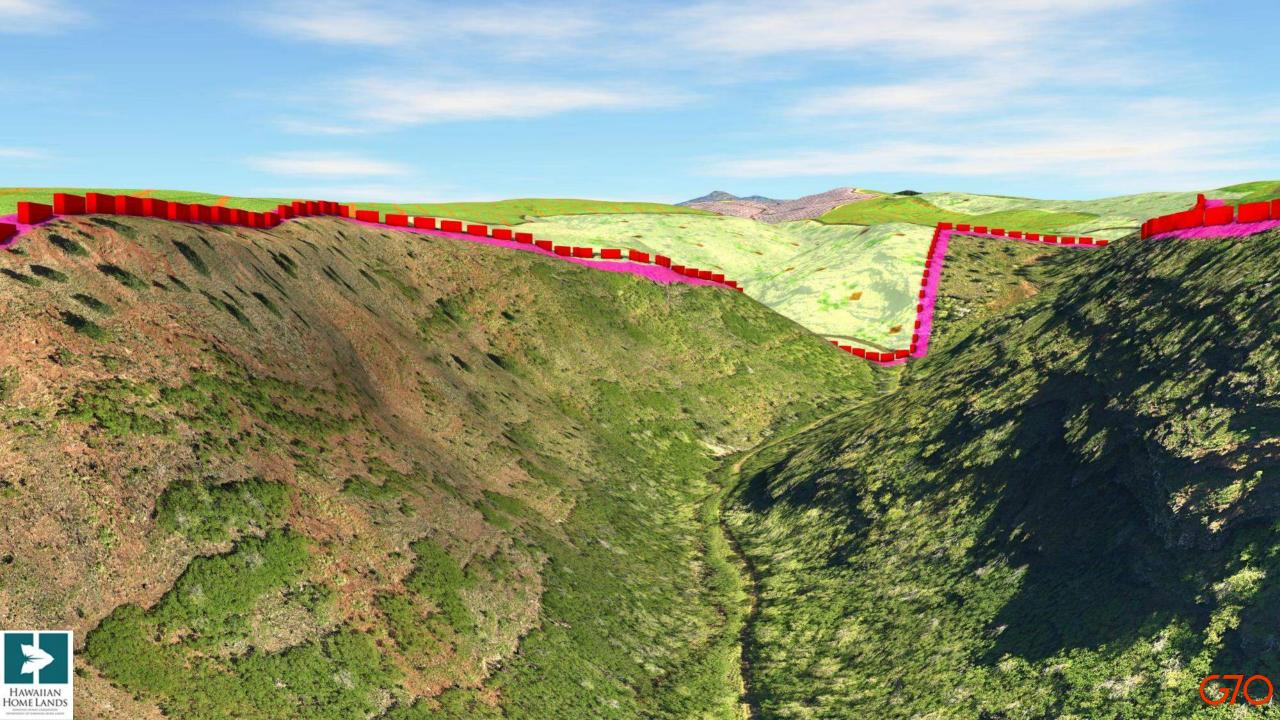






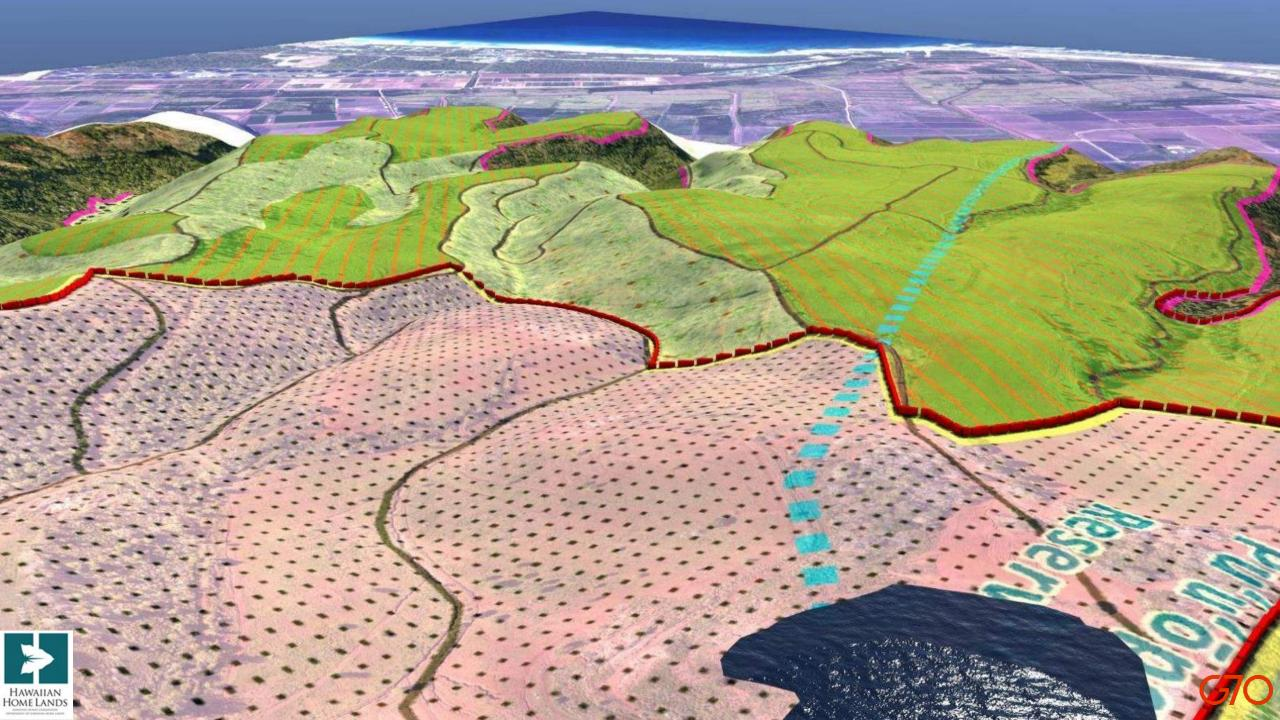


G7C









# Mentimeter



- ✓ Please go to <a href="www.menti.com">www.menti.com</a> (Questions 8-9)
- ✓ Enter the code: 65 19 93
- ✓ Series of questions with responses in live time by all participants
- ✓ Responses will become part of the consultation report

### Next time: Evaluating Lot Schemes

#### Key things to Consider:

- Number of lots awarded
- Size of parcels
- Density
- Sharing burdens of maintenance and improvements
- Activities/uses adjacent to lots
- Future build-out needs

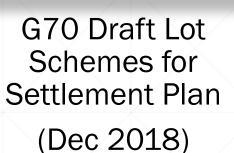
Beneficiary
Meeting #1 Input
on Settlement
Plan
(Nov 2018)

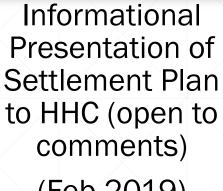
Beneficiary
Meeting #2 Input
on Lot Schemes
& Preferred
Option
(Jan 2019)

Project Timeline











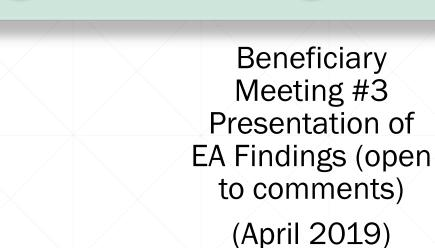




Draft EA Completed & Filed with OEQC with 30-day public comment (March 2019)

### Project **Timeline**

Draft FEA/FONSI based upon public review and comment (May 2019)





(June 2019)

















# Mentimeter



- ✓ Please go to <u>www.menti.com</u> (Questions 10)
- ✓ Enter the code: 65 19 93
- ✓ Series of questions with responses in live time by all participants
- ✓ Responses will become part of the consultation report

#### Contact:

Wesley Bradshaw,

Kawika McKeague, AICP

808-523-5866

DHHLPuuOpae@g70.design

QUESTIONS?

Pipi a holo ka'ao...



